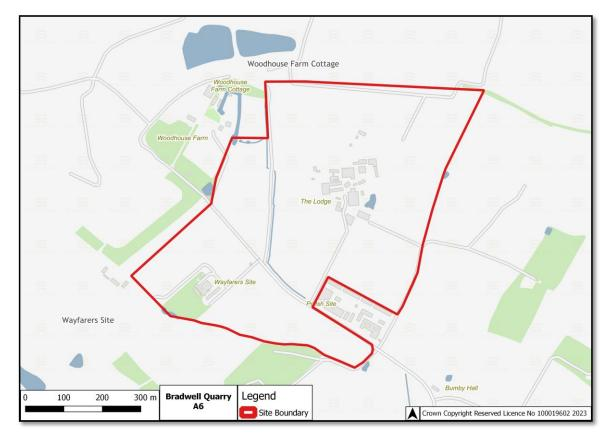
Review of Essex Minerals Local Plan 2014

Assessment of Candidate Sand and Gravel Sites

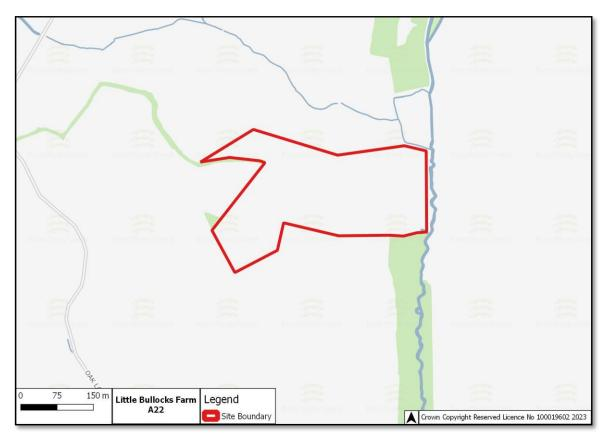
# **Appendix J**

# **Candidate Sites Red Line Boundaries**

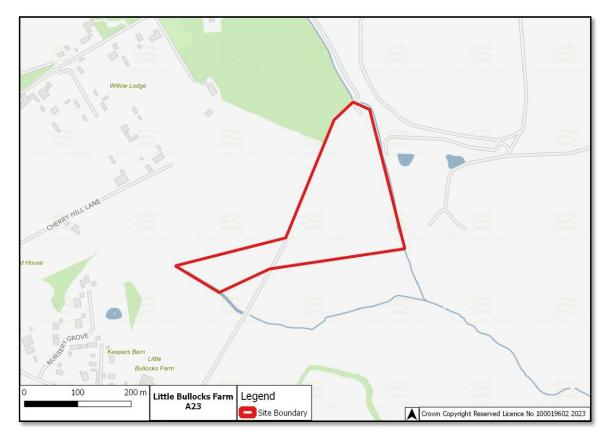
# A6 - Bradwell Quarry



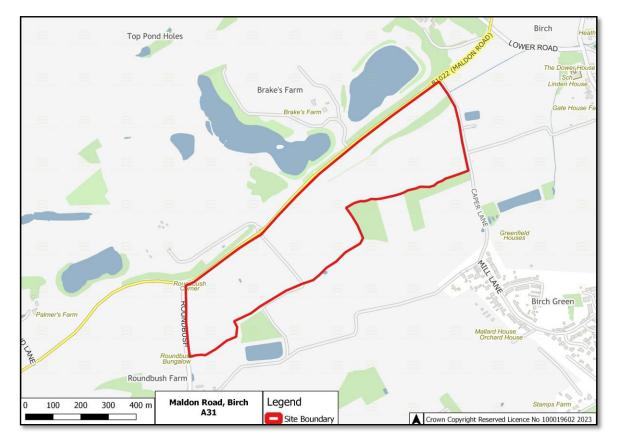
# A22 - Bullocks Farm



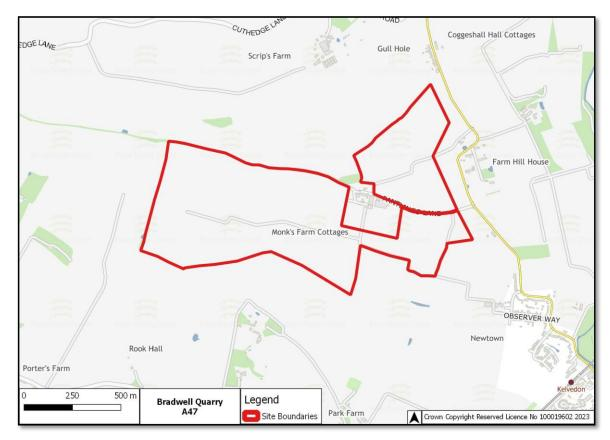
## A23 - Bullocks Farm



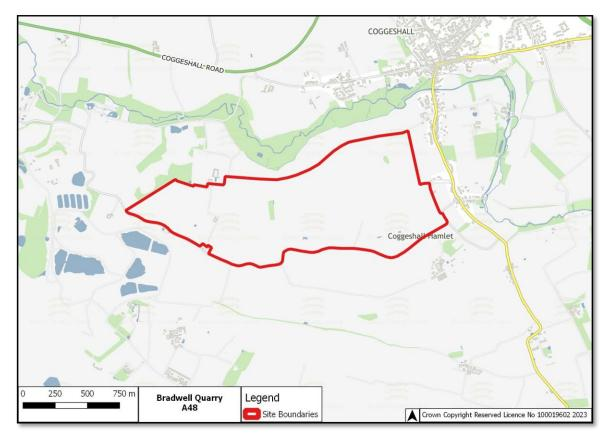
A31 - Maldon Road, Birch



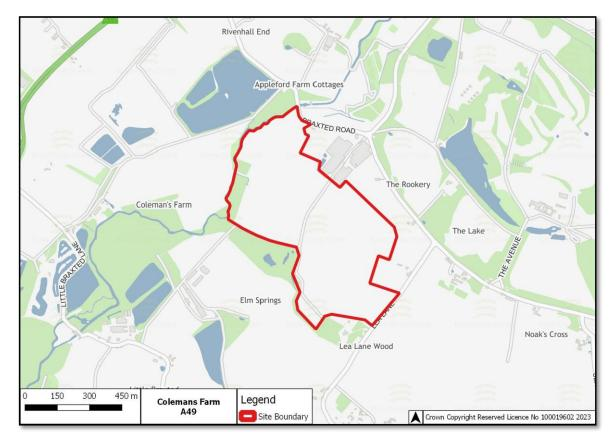
# A47 - Bradwell Quarry



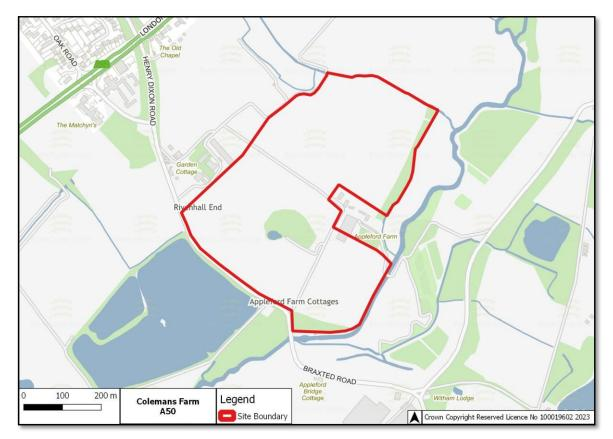
# A48 - Bradwell Quarry



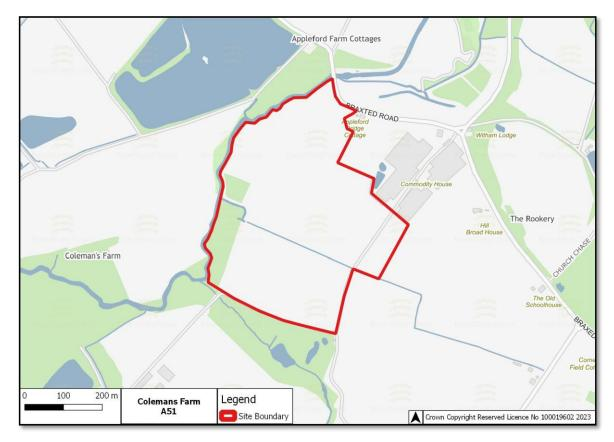
# A49 - Colemans Farm



#### A50 - Colemans Farm



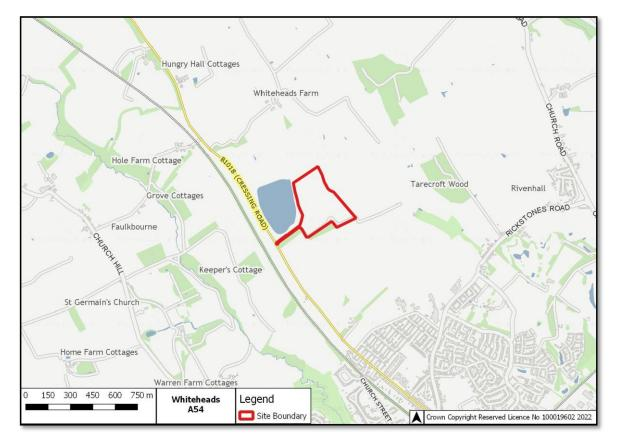
# A51 - Colemans Farm



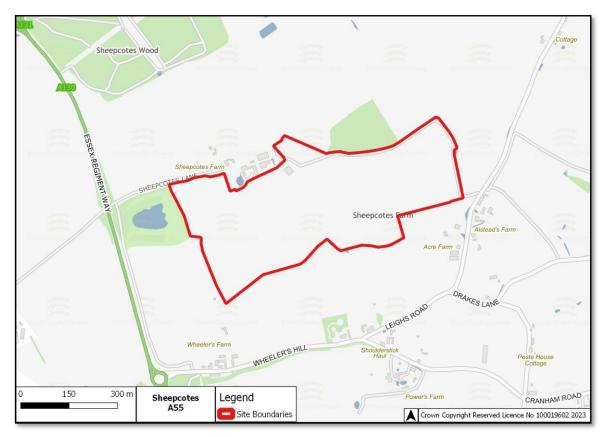
# A52 - Colemans Farm



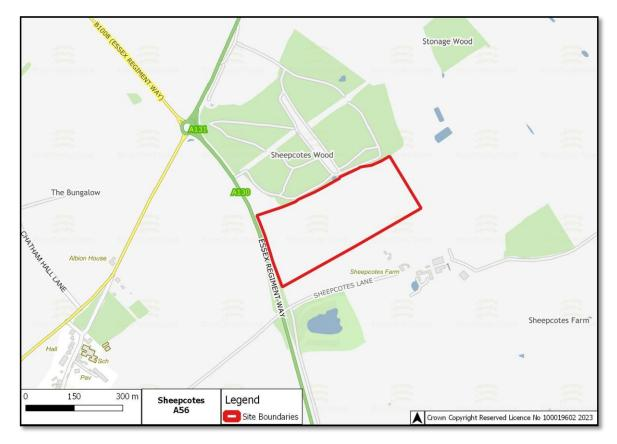
#### A54 - Whiteheads



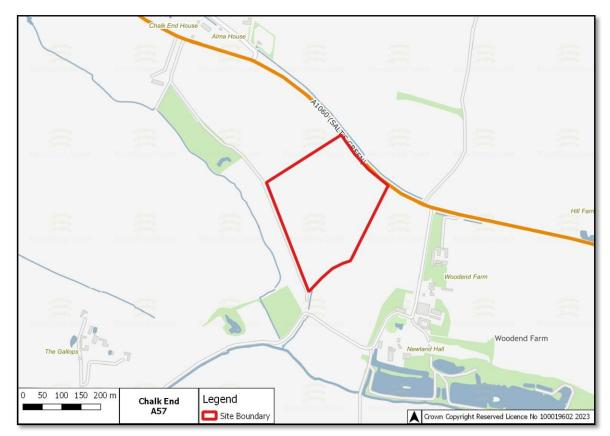
# A55 - Sheepcotes

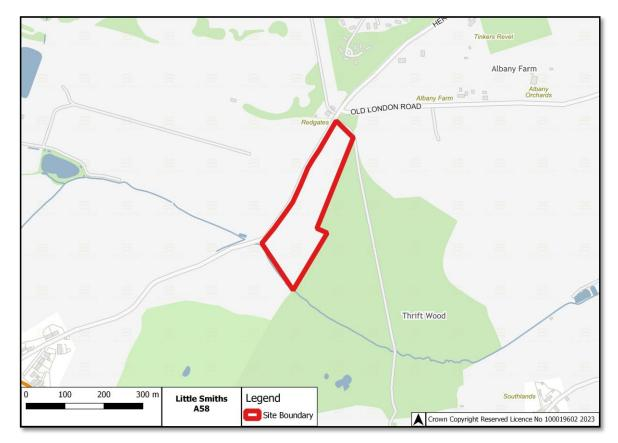


## A56 - Sheepcotes

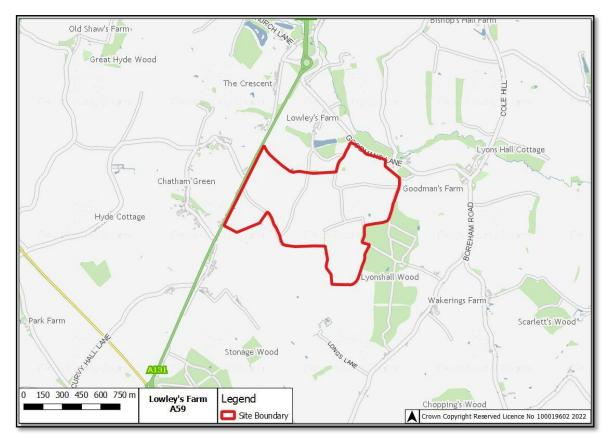


# A57 - Chalk End

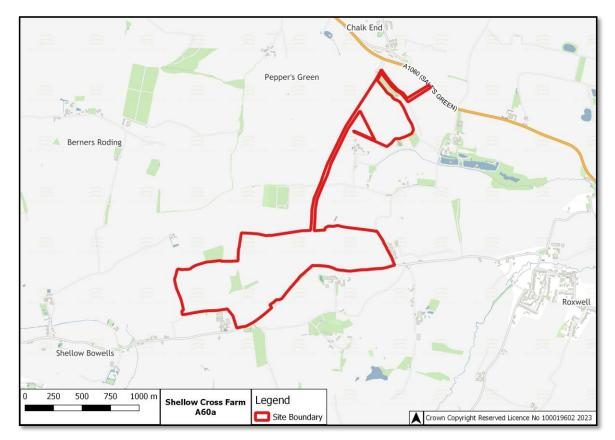




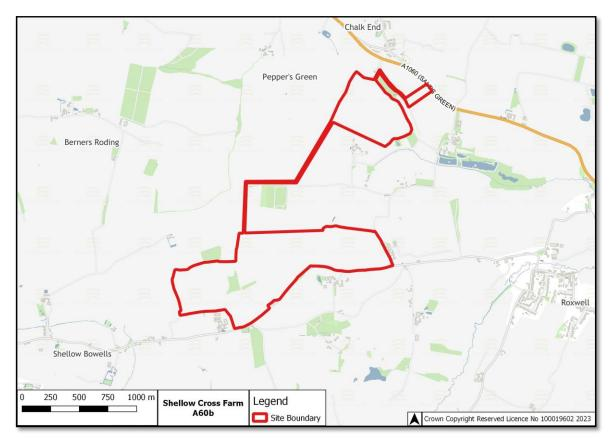
# A59 - Lowleys Farm



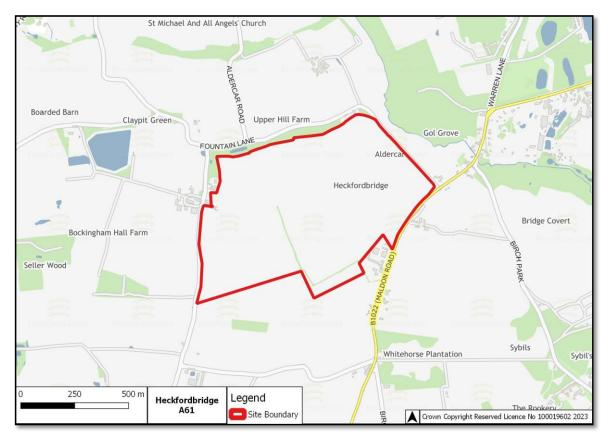
## A60a - Shellow Cross Farm



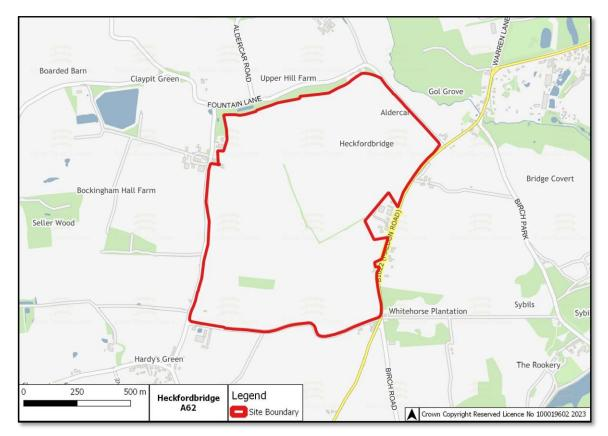
A60b - Shellow Cross Farm



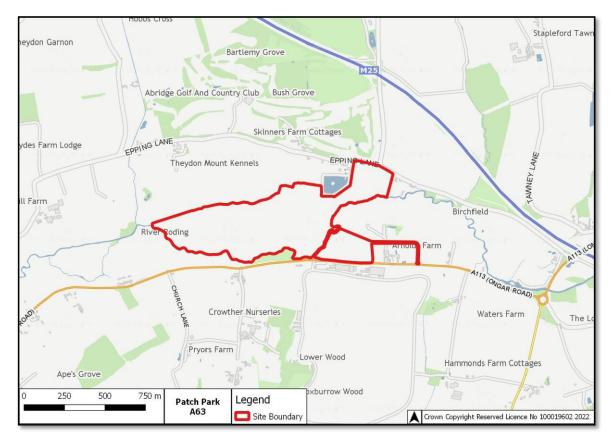
# A61 - Heckfordbridge



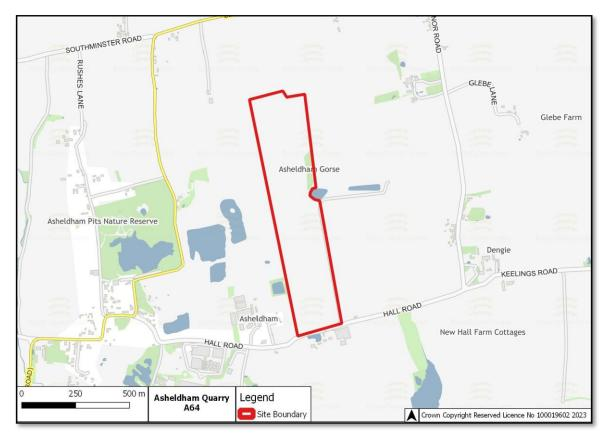
# A62 - Heckfordbridge



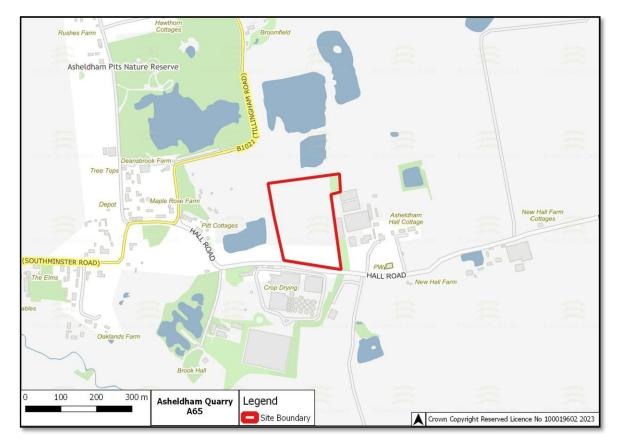
#### A63 - Patch Park



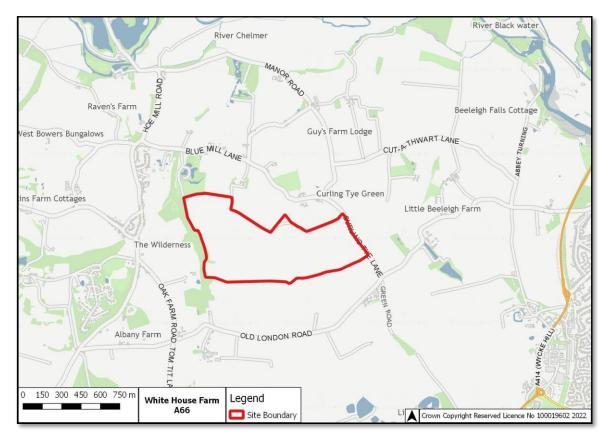
# A64 - Asheldham Quarry



#### A65 - Asheldham Quarry



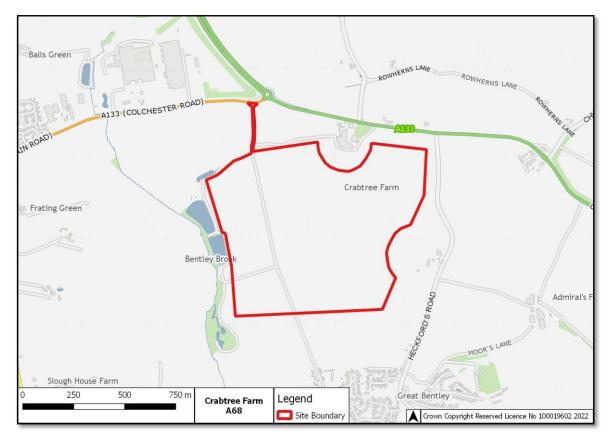
#### A66 - White House Farm



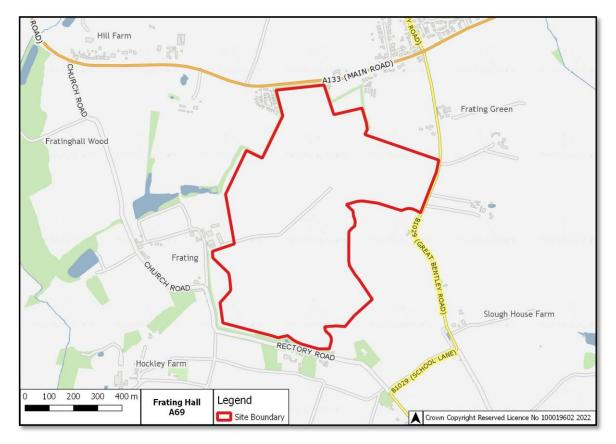
#### A67 - Church Farm



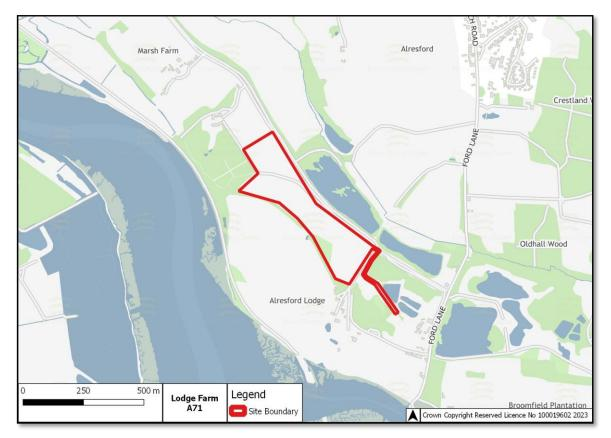
## A68 - Crabtree Farm



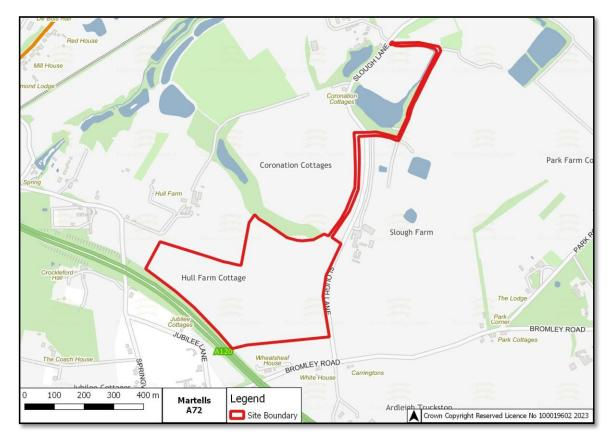
## A69 - Frating Hall



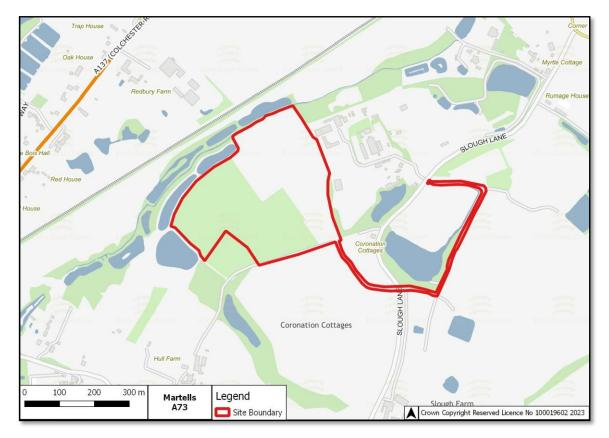
# A71 - Lodge Farm



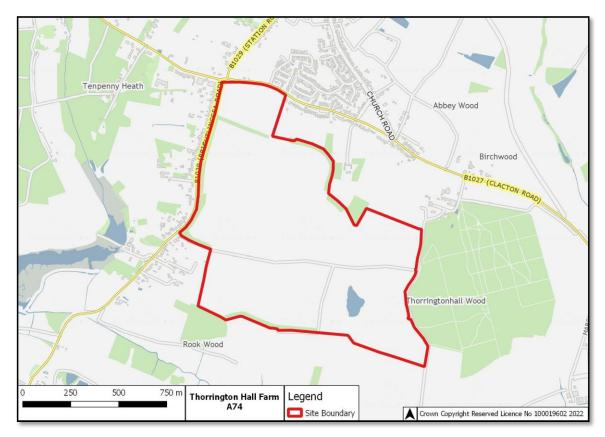
#### A72 - Martells



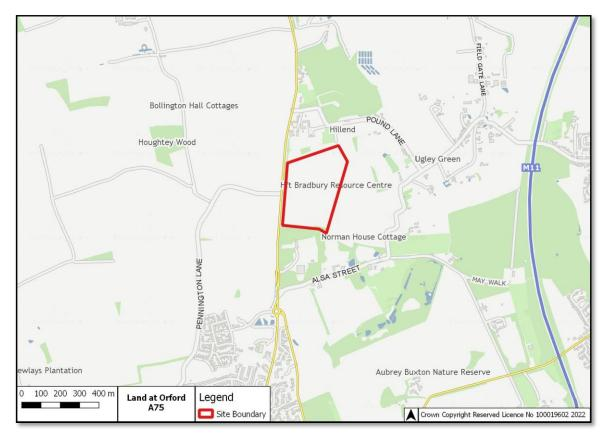
## A73 - Martells



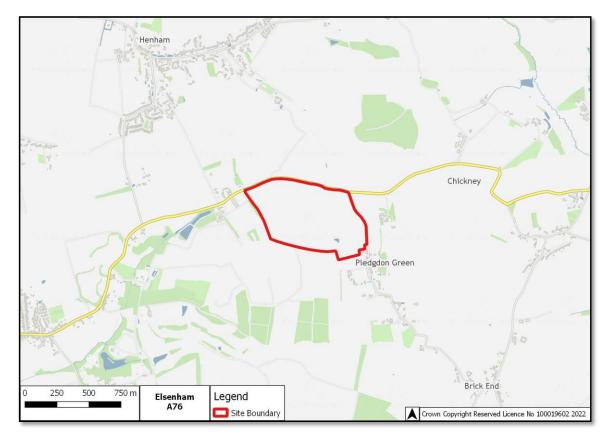
# A74 - Thorrington Hall Farm



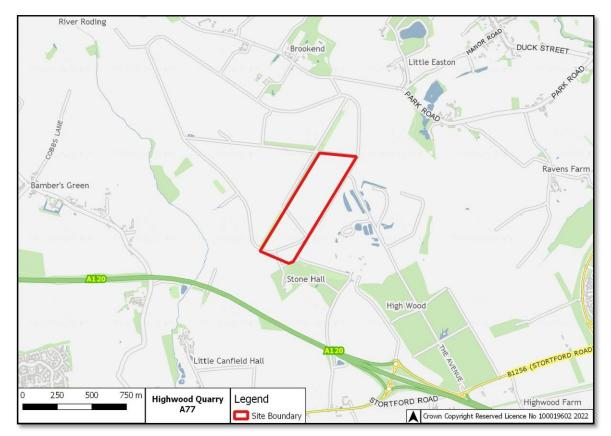
# A75 - Land at Orford



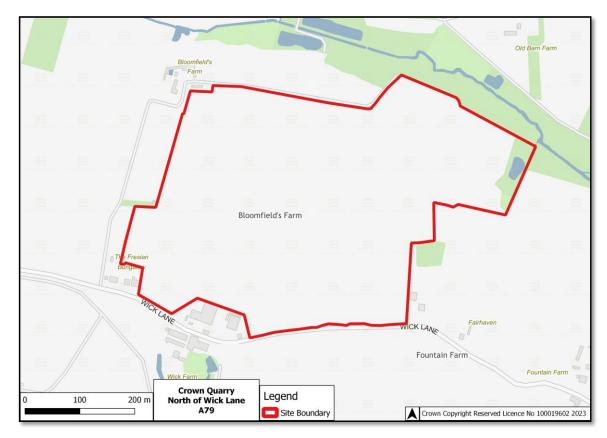
## A76 - Elsenham



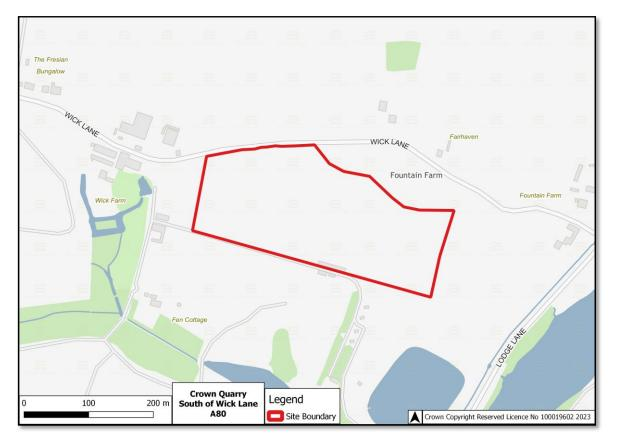
# A77 - Highwood Quarry



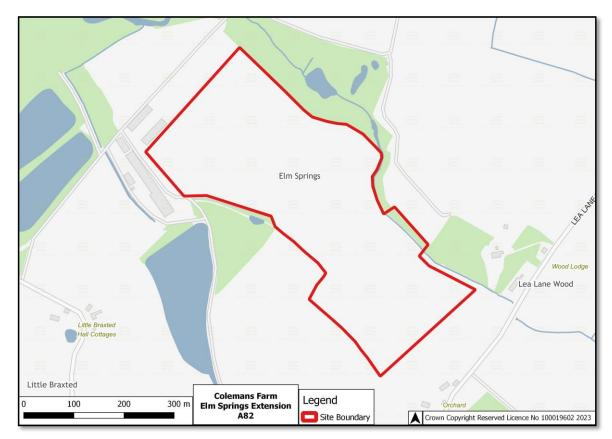
## A79 - Crown Quarry - North of Wick Lane



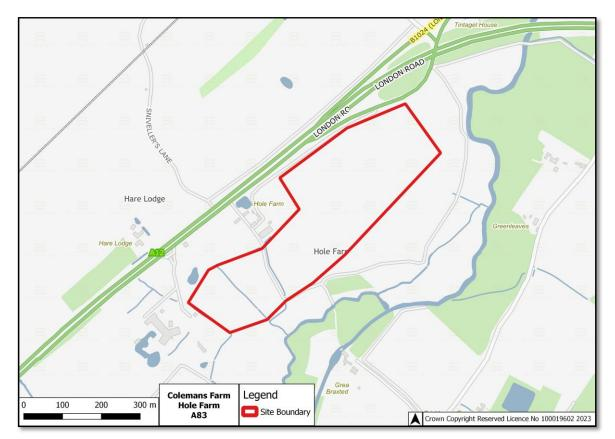
A80 - Crown Quarry - South of Wick Lane

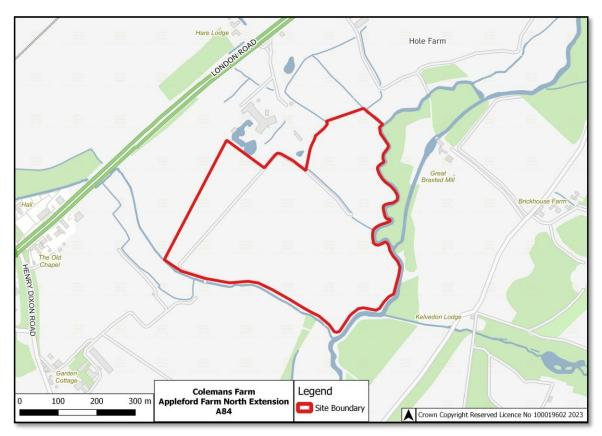


## A82 - Colemans Farm - Elm Springs Extension



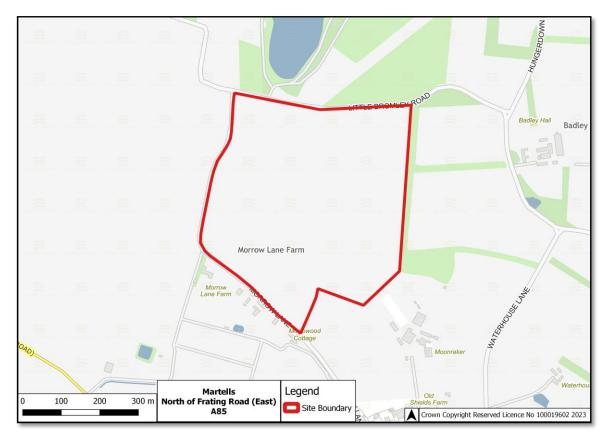
A83 - Colemans Farm - Hole Farm

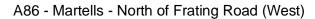


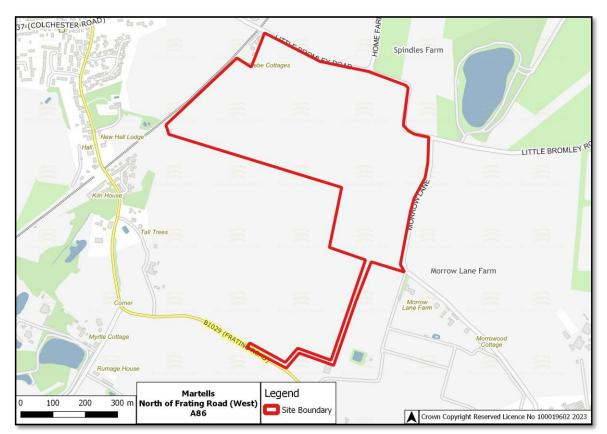


A84 - Colemans Farm - Appleford Farm North Extension

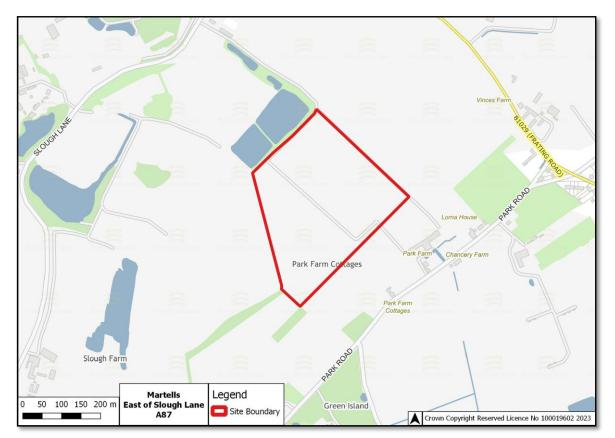
A85 - Martells - North of Frating Road (East)



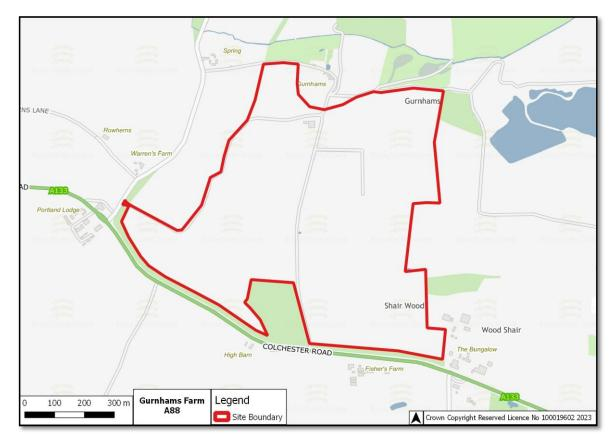




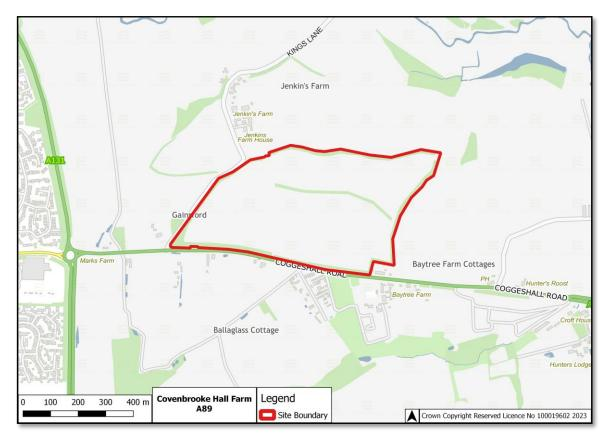
A87 - Martells - East of Slough Lane

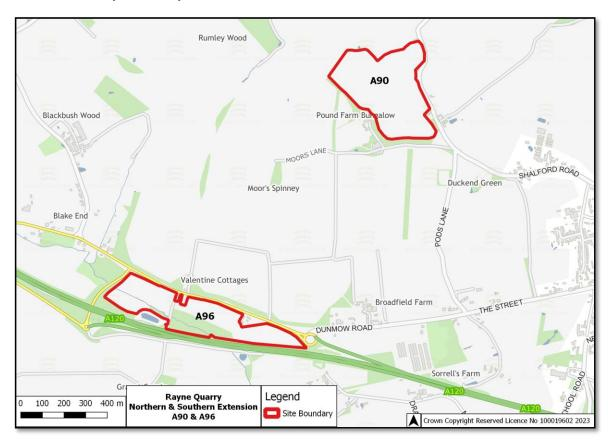


#### A88 - Gurnhams Farm



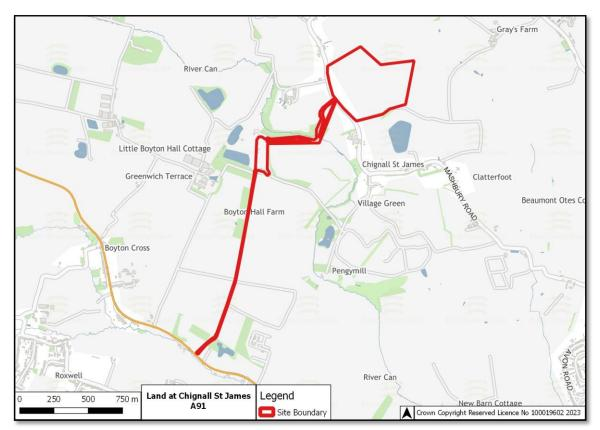
A89 - Covenbrooke Hall Farm

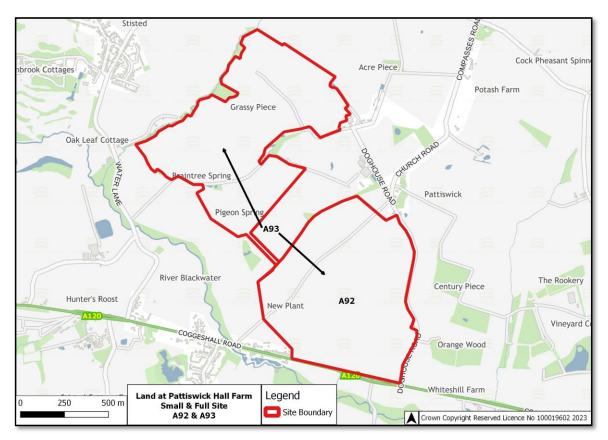




## A90 & A96 - Rayne Quarry - North & South Extensions

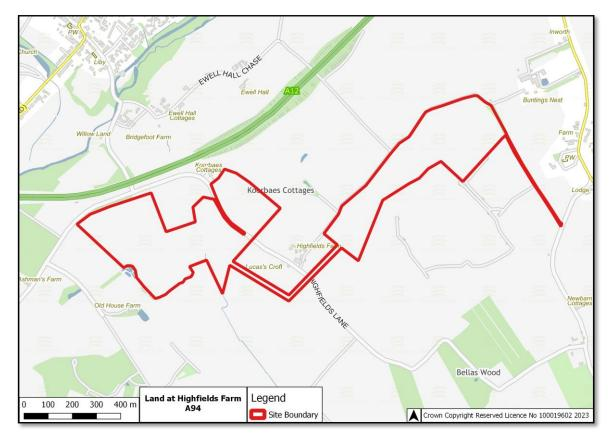
A91 - Land at Chignal St James



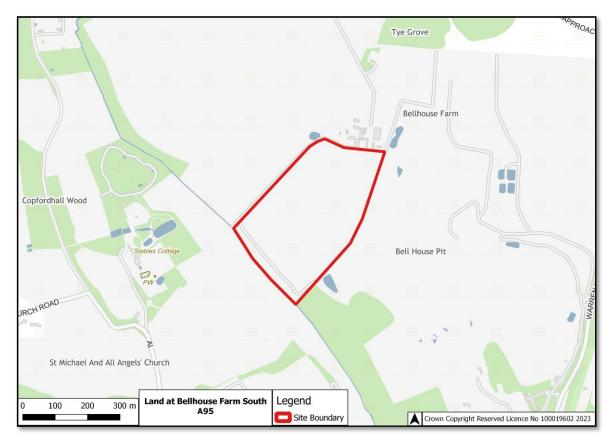


#### A92 & A93 - Land at Pattiswick Hall Farm - Small & Full Site

A94 - Land at Highfields Farm



## A95 - Land at Bellhouse Farm South



#### D7 - Land at Pond Farm

